Appendix

Item#	<u>Title</u>	Page(s)
1	Village Board Resolution for County MM1/MM2 Grant IMA	2
2	Outreach Letters	3
3	Literature Distribution Log	4
4	Saw Mill River Coalition Enterprise Newspaper Article	5
5 a, b, c	Ardsley Villager Newspaper Articles	6
6	Ardsley School District Newsletter Article	7
7	"Ardsley Day" Event	8
8	Outfall Testing Map and Field Testing Sheets	9 - 13
9	Ardsley High School AP Environmental Science Drain Mapping	14 - 15
10	"Clean Your Backyard Stream" Event	16
11	Spills and Illegal Dumping Log	17
12	Stormwater Runoff Issues Log	17
13	Department of Public Works Operations Log	18 - 28
14	Village Board Resolution for SMSI Salt Shed Grant	29

Item 1: Municipal Resolution Authorizing IMA with Westchester County Planning Department

Attachment B -- Municipal Resolution Water Quality Improvement Projects and Nonagricultural Nonpoint Source Projects Municipal Resolution Resolution authorizing the items listed below pursuant to the Bond Acts enacted in 1965, 1972 and 1996 and the Environmental Protection Fund, as well as federal grant awards available for such projects. WHEREAS, Village of Ardsley (Legal Name of Municipality) herein called the "Municipality", after thorough consideration of the various aspects of the problem and study of available data, has hereby determined that certain work, as described in the Project Work Plan prepared by Westchester County and submitted to the New York State Department of Environmental Conservation, is desirable, is in the public interest, and is required in order to implement a public education and outreach program; and WHEREAS, the Environmental Conservation Law ("ECL") authorizes State assistance to municipalities for water quality improvement projects by means of a contract, and the Municipality doesns it to be in the public interest and benefit under this law to be a municipal partner to the County's contract with the State for the Project; NOW, THEREFORE, BE IT RESOLVED BY _ Village of Ardsley Board of Trustees (Governing Body of Municipality) That George F. Calvi, Village Manager (Name and Title of Designated Authorized Representative) or such person's successor in office, is the representative authorized to act in behalf of the Municipality's governing body in all matters related to State assistance under ECL Articles 17, 51 and 56 and/or any applicable federal grant provisions. The representative is also authorized to enter into an intermunicipal agreement with Westchester County to work with and through the County of Westchester as the lead party to make application. execute the State Assistance Contract, submit Project documentation, and otherwise act for the Municipality's governing body in all matters related to the Project and to State assistance; and That the Municipality agrees that it will fund its portion of the cost of the Project through eligible in-kind services and that resources will be available to meet the Municipal Partner commitment by the contract end date (March 1st, 2009); and That one (1) certified copy of this Resolution be prepared and sent to the Westchester County Department of Planning; and That this Resolution take effect immediately. I certify that the above resolution is a true copy of a resolution adopted by the Board of Trustees of the Village of Ardsley at its regular meeting held on August 6, 2007. Parbara A. Berardi, Villago Clerk Dated: August 7, 2007

That the att	ached Resolution	on is a true and oor	rect copy of the F	esolution, as regularly
adopted at a legal)	y convened me	eting of the _Villag		
			(Name of Govern	ning Body of Applicant)
duly held on the Resolution	6° day o	of August	. 2007_	; and further that such
has been fully reco	rded in the	Minute Be	ook f Record Book)	in my office.
In witness t	hereof, I have h	ereunto set my har	nd this 7th	day of
America	2007			
August_	· 2007			
August	. 2007	N.		
August	. 2007	K.		
August	. 2001	×.	Bush	ara A. Beren
August	. 2007	·	A Signatu	ara A. Bran
August		al, impress here.	Lies b Signatu	e of Recording Officer

Item 2: Outreach Letters

Village of Ardsley

JAY 5. LEON

THESESS
ARRY J. NARDECCHIA, JR. - Deputy Maper
GARY J. MALONE
PETER R. PORCINO
SEVERLY A. LEVINE

107 Ashford Avenue Ardslay, New York 10502 (914) 693-1550 Fax (914) 693-2706.

Village Manager GEORGE F. CALVI Village Treasurer MARION DE MAIO

Village Clerk BARBARA A. BERA

April 26, 2007

Dear Neighbor:

As part of the Phase II Stormwater Management Program, storm drains on your block are being marked as a reminder not to litter or dump any materials into the drain. Ardsley High School Students are undertaking this activity as part of their studies in Advanced Placement Environmental Science. They are also mapping the location of the storm drains and this data will be included in the 2007 Stormwater Annual Report which will be posted at www.ardsleyvillage.com. This Stormwater Management activity is being overseen by Lorraine Kuhn, Village of Ardsley Stormwater Management Assistant.

We thank the students for their volunteer efforts and we thank you for following the directive to keep the drain and our receiving waters clear of garbage and debris. Comments may be sent to stormwater@ardsleyvillage.com.

Sincerely yours,

Lorraine Kuhn Stormwater Management Assistant Village of Ardsley

AHS AP Environmental Science Class Letter to Residents

Village of Ardsley



507 Ashford Avenue Ardsley, New York 10502 (914) 693-1560 Fax (914) 693-3706 www.ardsleyvillage.com Village Manager GEORGE F. CALVI Village Treasurer MARION DE MAIO

Village Clerk ARBARA A. BERARDI Mayor

Trustees

LARRY J. NARDECCHIA, JR. - Deputy Mapin
GARY J. MALONE
PETER R. PORCINO
REVENUE A. LEVINE

Village of Ardsley



507 Ashford Avenue Urdsley, New York 10502 (914) 693-1550 Fax (914) 693-3706 GEORGE F. CALVI Willage Tressurer MARION DE MAIO

Village Clerk

September 27, 2007

Dear Neighbor:

As part of the Phase II Stormwater Management Program, all water bodies, including backyard streams and ponds, and all other stormwater drainage conveyances in the Village of Ardsley were located and mapped for inclusion into Village GIS (Geographical Information System). We have now progressed to the outfall monitoring phase of the Stormwater Program. Our aim is to assess our runoff water and ultimately send cleaner water to our local receiving bodies, the Saw Mill River and Sprain Brook and Reservoir.

Please welcome the Village volunteers and student workers who are helping us to accomplish the monitoring task. We greatly appreciate your kindness in allowing them to check the water which runs through your property. This task has been mandated by the Federal (Environmental Protection Agency) and State (NYS Department of Environmental Conservation) governments and you are fulfilling your role as a good citizen in helping with our efforts.

If you have any questions about the monitoring program or Phase II Stormwater Management, please email stormwater@ardsleyvillage.com or call Barbara Berardi, Village Clerk, at 693-1550.

Thank you very much for your helpful cooperation.

Sincerely yours,

Lorraine Kuhn Stormwater Management Assistant Village of Ardsley

Outfall Testing Letter to Residents

February 21, 2008

The Village of Ardsley is a participating municipality in the Phase II Stormwater Management Program, sponsored by the US Environmental Protection Agency (EPA) and administered in New York State by the Department of Environmental Conservation (DEC). The aim of this federal program is to clean up all the waters of the United States and make them fishable and swimmable. Our Village responsibility is to make our bordering water bodies, the Saw Mill River and the Sprain Brook, into cleaner, healthier waterways.

Everyone in the Village is helping out. Residents are being asked to try to keep rain runoff on their properties, limit the use of chemicals on their lawns, pick up pet waste, recycle and don't litter. Businesses can help, too, by sweeping streets and sidewalks, properly managing garbage, cleaning up spills, having proper storm and sanitary sewer connections and never throwing anything down the storm drain. Please look over the attached brochure, After the Storm, for some tips on how you can help our efforts to keep good, clean water running through our community.

If you have any questions, please call 693-1550 or email stormwater@ardsleyvillage.com. Thanks for making Ardsley a better place to live and do business!

Sincerely yours,

Lorraine Kuhn Stormwater Management Assistant Village of Ardsley

Letter to "Hotspot" Businesses

Item 3: Literature Distribution Log – number of copies taken (3/10/2007 – 3/10/2008)

LOCATION											
	"After the Storm" (EPA 833 B03002)	"Make Your Home the Solution to SW Pollution" (EPA 833B03003)	"Water Efficient Landscaping" (EPA 832F02002)	"New Req's for Small Construc Projects" (NYSDEC)	"When It Drains" bookmark (Hudson River Estuary)	"Clean Water Everybodys Business" bookmark (EPA)	"Step by Step" (LI Sound Study EPA)	"Guide to Living in Harmony with Streams" (Chemung County 2006)	"Using Smart Growth as SW BMP's" (EPA 231-B- 05-002)	"Local Open Space Planning Guide" (NYSDEC 2004)	Outreach Letters (see Item 2)
Village Hall		3		2							
Library		3					5				
Comm		1	2				2				
Center		1	2								
Building				3							
Inspector											
Planning									1	1	
Board											
AHS AP						5					3
Env Sci											
class					_						
"Clean					7	6					
Your Backyard											
Stream"											
event											
"Ardsley	4	4			45						
Day"											
event											
Business	18										18
Outreach											
Outfall	2										7
Testing			, D D								

Other items distributed: 3 "Don't Dump, Drains to Saw Mill River" (SMRC) bumper stickers given out at Village Hall
19 Village of Ardsley SW Program refrigerator magnets given out at "Ardsley Day" event.

Item 4: Saw Mill River Coalition Clean-up 4/22/2007



Freely Militarys, Sarah Cossoc and Care time Hate of The Markets School plot up trace along the Saw NES Tiver Parkway.

Volunteers clean up what others cast off

By Hindra Limital

A inter-size matterns will be compared to the state of the state

at 2003 A.m. and continued through the middle of the attention, natural about 115 begs of treet, its define, about 20 yags worth that members of the Kwakitu, and Cannang Cals col-lected from the river. On land, the control was picked on along the Stuti-County Testicoly, Larveston Street, and Son Sell, force from and Son Sell, force from the control of the control of the first also known as "Bourzeles", which had no see a cases when the river

tend or arrane at areas when the river is blocked by most or larger debris. The publics cleared an especially large fookage from the new south of Lawrence Street.

"Most people don't think that just throwing a buttle is illegal dumping,

Cleanup

CONTINUED FROM PAGE B

but it is," Mitroff said, "Somehow this sort of litter is an OK part of society."

The dumping problem was evi-dent when the Nor'easter on April 15-16 caused the river, and its unnatural contents, to overflow its banks. The flood damaged businesses and homes on both sides of the Saw Mill and closed the parkway for two days.

"I think they were shocked by how much litter there was," said Mary Schellhorn about the students from Masters, where she works as a senior class adviser and director of communications. Schellhorn, who is also a Dobbs Ferry resident, said she personally was "horrified" by what was found.

Though the cleanup was organized prior to the Nor easter, Mitroff was not surprised by what the flood brought to the surface.

"I knew what I was going to see," she said. "I knew was going to see a lot of stuff that I didn't want in the river."

In response to what was found, the Coalition is planning to hold more frequent cleanups in the future. It is also going to continue the vine-cutting project organized by its Restoration Action Team, known as the River RATz. The next Free-A-Tree event will be Saturday, May 5, at 9:30 p.m., off the Parragut Avenue exit of the northbound Saw Mill River Parkway.

For more information about the Coalition, visit www.sawmillrivercoalition.org. To learn more about the Kayaking and Canoeing Club, go to http://newlysingle.meetup.com/687.



ID-RES RESIDENCE PARADOSINE ENTERPRISE

Ann-Marie Mitroll signs up volunteer Steve Brennan of Dobbs Ferry.



Lending a hand

Jackle Silvermen, on Antsky righ School senior, hasis a fire out the wards during an Earth Day clean-up along the Saw Will River on Sunday, April 22. For more intermetion, see Page 3.

Items 5a, b & c: "The Ardsley Villager" Newsletter articles

The Ardsley Villager

HOUSEHOLD CHEMICAL DAY COMES TO ARDSLEY

The Village of Ardsley is in receipt of the revised 2007 Westchester County Household Chemical Cleanup Days Schedule. For the first time ever, the event will be held in Anthony Veteran Park in Ardsley on Heatherdell Road (across from McDowell Park). The dates and times are as follows:

Friday, Oct. 5: 1:00 pm to 3:00 pm Sat., Oct. 6: 9:00 am to 3:00 pm

Items which can be dropped off include (but are not limited to) photo & pool chemicals; automotive fluids; pesticides. insecticides, flammable liquids: polishes and waxes; cell phones: mercury thermometers: computers & monitors; automobile tires (10 limit); fire extinguishers; small propane tanks, etc. Do not bring oil and latex paint, motor oil, vehicle batteries, smoke & fire detectors, fireworks. ammunition. pharmaceutical or medical waste. For more details, please refer to www.ardsleyvillage.com or call the Household Chemical Hotline at 914 813-5425.

The Ardsley Villager

STORMWATER PHASE II PROGRAM PROGRESSES BY LEAPS & BOUNDS

Volunteer Stormwater Maven Lorraine Kuhn asks "Is your backyard stream clean?" answer may be "yes." Dr. Kuhn and student intern Brian Japinga have tested six sites around the entire perimeter of the Village. There's a fair amount of trash and debris, but the water itself is mostly clear and odor free, pH 7 and testing negative for common pollutants. That's good news for the Sprain Brook and Saw Mill River, our receiving water bodies. Testing will continue until we've checked all 57 of Ardsley's outfalls, then the cycle will begin again as a permanent program.

Part of our Phase II SW Program has involved bringing GIS (geographic information systems) to Ardsley. Presently, we are working with Westchester County IT and the Greenburgh Assessor's Office to upgrade and link our system. Please contact Barbara Berardi, Village Clerk, or Planning Secretary Lois Duggan at 693-1550 to find out more about these new services. Our link to the County is still "under construction" (please note that the "search" function is not quite functioning yet) but, for a sneak peek, go to: http://giswww.westchestergov.com/ consolidatedemap/viewer.aspx?Ac tiveId=Municipal%20Boundaries& Query=WCMUN.NAME='Ardsley'& QueryZoom=Yes .

Hard to believe that Year 5 of Phase II Stormwater Management 5 year program is ending this December 2007. Have you done something in the past 5 years to improve our water quality? Perhaps you've started recycling more, started composting pet waste or helped out in a clean-up effort? Have you planted a rain garden, replaced lawn with plants or mulch. cut down on herbicide/pesticide use? Do you use a rain barrel or have you redirected your downspouts (at least 10 feet away from your basement, your property lines and the street, preferably directed to a dry well)? Did vou replace your asphalt driveway with porous pavers or cut down on salting your driveway in the winter? If you've done anything, however small, to help improve our water quality. we'd love to hear about it and we need to include it in our final Annual Report to NYSDEC. Please stormwater@ardsleyvillage.com or drop us a note addressed to 507 Ashford Ave Stormwater Ardsley NY 10502. Keep up the good work and remember: ONLY RAIN DOWN THE STORM DRAIN!

THE ARDSLEY MIDWAY

Supplement to the January 2008 Ardsley Villager

NO SNOW IN THE ROW!

That's right! Please keep your shoveled snow out of the Right-of-Way, the street that runs past your property. Snow is still "storm water", albeit frozen water. Shoveling it on to grassy vegetated areas gives it a chance to melt back into the ground instead of washing into the storm drain system. Also, pushing your snow back into the street creates a traffic hazard, especially when it freezes up again.

Another winter storm water tip is to try to use a minimum of salt and delicer. Salt is a major pollutant in our runoff. Please try to break up key patches instead. Better yet fix those leaky gutters and direct downspouts away from paved surfaces and walkways so you can prevent slippery patches from forming.

Have a safe and happy winter and don't forget to catch our new Storm water Video, "After the Storm," airing at 7:00 PM and 7:30 PM daily on Chennel 75 Ardsley CATV. -- Lorraine Kuhn

Item 6: Ardsley School District Newsletter article



Integrated Pest Management (IPM)

IPM is a process for managing, preventing and suppressing pests with minimal impact on human health, the environment and non-target organisms. IPM incorporates all reasonable measures by properly identifying, monitoring and controlling pests through the use of cultural, physical, biological and chemical control methods to reduce pests to acceptable levels. Pesticides are only used as a last resort, and if pesticides are needed, the least toxic pest-specific alternative is always selected. It is rare that we have to use a pesticide. There were no pesticides used in any of our buildings last year.

Pesticide Neighbor Notification Law

The Pesticide Neighbor Notification Law, Section 409-h of the Education Law requires schools to provide a written notice to all parents, guardians and staff at the beginning of each school year that includes the following noints:

- pesticide products may be used periodically throughout the school year
- schools are required to maintain a list of parents, guardians and staff who wish to receive 48-hour written advanced notice of an actual pesticide application
- the name of the school representative to contact for further information

If you have any pesticide related questions, please call Joseph Urbanowicz, Director of Facilities and Transportation, at 693-6300 ext. 2208. If you would like to register to receive a written notification 48 hours prior to an actual application, please write to Mr. Urbanowicz at Ardsley UFSD, 500FarmRoad, Ardsley, NY 10502 indicating that you would like to be put on a list.

Village of Ardsley #NYR20A316

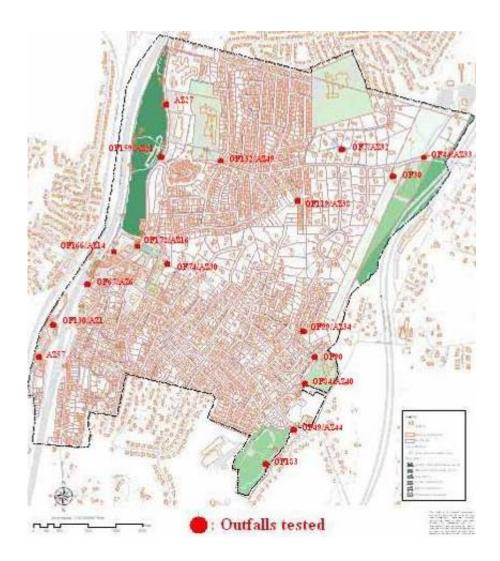
Item 7: Ardsley Day event September 16, 2007







Village of Ardsley #NYR20A316 Item 8: Outfall Testing Map, Data Sheets and Photos








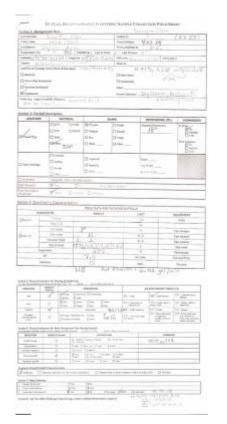




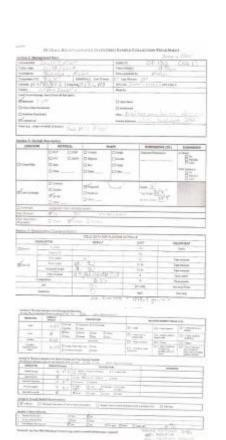


















-	1000		AN LONG TO DOOR	market like	and or Dis	tions.		
					115	100	Dayson - T	
bridge 11 Arms	and the			1100	1	1515	TWY 7	77.55
1.0140004	RETU						177.7	
-				- 2	-		4.15	
	-015	-4	Case to	-		-30-	Killia	
time :		716	AND STREET	Line		-9-	10100	
			CC3.22.10.	The				
Indiants ()		7 Se 100						
-				54	-			
District					_			
Same								1787
				- 73	-			
			ėje,	_				
menior but	http://	_						
- 0001309		907004		81675			PRINCE NO.	1
	(C) 40	- 0	or Bloom	1964		hen	907	12.400
1	0.6		No. Diese	100			39	100
Same	296	1000	III-	10-4				
	(2)4		3190	Die.	-			Cor
								85
	(2)	_						10000
	100		II record			-		
Tenne	54		12			100		
	-		10			-	100	
Line		-	10-			200	10	
the same			-			-	100	
No. 1 to C	-2	-	7				-	
April 1	-2							
April 199	-2		7			ini		namer .
April 1	2		***************************************			pell		Name of Street
Parket Nyteri Market Nyteri Market Ma Market Market Market Market Ma Ma Market Ma Market Ma Ma Market Ma Ma Ma Ma Ma Ma Ma Ma Ma	2		***************************************			pell		Tree
April 199	2		5,			100 mm		
Parket Nyteri Market Nyteri Market Ma Market Market Market Market Ma Ma Market Ma Market Ma Ma Market Ma Ma Ma Ma Ma Ma Ma Ma Ma			5,			2007 110 110 110 110		Desirem.
Parket Nyteri Market Nyteri Market Ma Market Market Market Market Ma Ma Market Ma Market Ma Ma Market Ma Ma Ma Ma Ma Ma Ma Ma Ma	2		5,			2007 110 110 110 110		Test Comments Task Comments Task Comments Task Comments Task Comments Task Comments Task Comments
Parket Nyteri Market Nyteri Market Ma Market Market Market Market Ma Ma Market Ma Market Ma Ma Market Ma Ma Ma Ma Ma Ma Ma Ma Ma			5,			2000 100 100 100 100 100 100 100 100 100		Test Comment Carl Comment Carl Comment Carl Comment Carl Comment Carl Comment
Per Basil			5,			100 mm		Test Comments Task Comments Task Comments Task Comments Task Comments Task Comments Task Comments
Per Basil			***************************************	/1000 1487		100 to 10		Test Commercial Commer
Per Basil			5,			100 to 10		Test Commercial Commer
Per Basil			5,	/1000 1487		100 to 10	49.7 50	Test Commercial Commer
And State of			5	/1000 1487		100 to 10		Test Commercial Commer
Per Basil			5	/1000 (487)		100 to 10		Test Commercial Commer
Den de			5	/1000 (487)		1000 1000 1000 1000 1000 1000 1000 100	49.73	Desirement of the control of the con
Property of the second			1 1 1 1 1 1 1 1 1 1 1 1 1 1 1 1 1 1 1	/1000 (487)		1000 1000 1000 1000 1000 1000 1000 100	44.7 5	Desirement of the control of the con
Description of the second of t			5	Man Ave =		2007 1.00 2.00 2.00 2.00 2.00 400 400	49.73	Tentana Tentana Tentana Tentana Tentana Tentana Tentana Tentana Tentana Tentana Tentana Tentana Tentana Tentana Tentana Tentana
The Second Secon			1	/1000 (487)		200 (1) (1) (2) (3) (4) (4) (4) (4)	7.73	Ten Inner Int Inner
Park State Control of the Control of		100	5 1 1 1 1 1 1 1 1 1 1 1 1 1 1 1 1 1 1 1	ALC:		200 100 100 100 100 100 100 100 100 100	7.73	Ten Inner Int Inner
The Second Secon		7	5 1 1 1 1 1 1 1 1 1 1 1 1 1 1 1 1 1 1 1	ALC:		200 100 100 100 100 100 100 100 100 100	7.73	Tentana Tentana Tentana Tentana Tentana Tentana Tentana Tentana Tentana Tentana Tentana Tentana Tentana Tentana Tentana Tentana
Description of the second of t	72	1 1 1 1 1 1 1 1 1 1 1 1 1 1 1 1 1 1 1	1	ALC:		200 100 100 100 100 100 100 100 100 100	44.7 5	Ten Inner Int Inner
	The state of the s	The state of the s	5 1 1 1 1 1 1 1 1 1 1 1 1 1 1 1 1 1 1 1	ART.		200 100 100 100 100 100 100 100 100 100	7.73	Ten Inner Int Inner
Description of the second of t	72	The state of the s	5 1 1 1 1 1 1 1 1 1 1 1 1 1 1 1 1 1 1 1	ALC:		200 100 100 100 100 100 100 100 100 100	7 7 7 30 0 2 2 2 3 3 3 3 3 3 3 3 3 3 3 3 3 3 3 3	Tend Tomory Tax Tomory
	To the second se		5	ART.		200 100 100 100 100 100 100 100 100 100	7.73	Tend (memor tak) to the first (memor tak) to t
	The second secon		5 1 1 1 1 1 1 1 1 1 1 1 1 1 1 1 1 1 1 1	Aug T		200 100 100 100 100 100 100 100 100 100	7 7 7 30 0 2 2 2 3 3 3 3 3 3 3 3 3 3 3 3 3 3 3 3	Tend Tomory Tax Tomory
	The second secon		5 1 1 1 1 1 1 1 1 1 1 1 1 1 1 1 1 1 1 1	Access to the second	# - P	200 100 100 100 100 100 100 100 100 100	7 7 7 30 0 2 2 2 3 3 3 3 3 3 3 3 3 3 3 3 3 3 3 3	Tend (memor tak) to the first (memor tak) to t
	The state of the s		5	Aug T	# - P	200 100 100 100 100 100 100 100 100 100	7 7 7 30 0 2 2 2 3 3 3 3 3 3 3 3 3 3 3 3 3 3 3 3	Tend (memor tak) to the first (memor tak) to t





M courts	d=	0= 0	100	E
Sterroom	Chies Chies Chies	0	777	
trong trong	20 4	Little of F		
haritan I. Com	ALVADOR .	1950 personal com	me inchesal	200
Olem I				100
			-	
	711-846			Seriese
Destil-1	Trive side		1946	Title deleter
	the sale light		0.9	Figureliano
	100-4 Park			Novel
	(Selection)	95%	- 4	Partnersh
	98	D.Z.	picture.	Asserption

-	40.00		m++++				eri di
-	112	2 620	e propose.		1	ft -maint	7-2-
-	11:22		200		130	10.05	7.00
1040			-0.000		Charles	10 14	10. No.
-	-		100		1-1	197	2.75
				11:00		62 (11)	
			es Otem			or Diese	
eccessor.		No.	4		111,000	77177	
		Uhro.					





	2-1	200		
etim-f, Dys	mais process			
		THE REST OF SAME	ACTUAL CO.	
	100.007.95	98007	167	Approved to
Description				Auto
	Terrorit	1 1 1 5 3 1	-	
	775-967	104		No. or other
Seed	701-100	10	3-4	Territorio .
	Tripland Inter-	Act Add to the	0.60	September 1
	700 0 0000	COLLEGE	- 1.	No seed
	Ingrise-	0.75		Services.
	*	1.5	1000	70149700
	rised 4	13	opt.	Timber
			OF CARCINET	2010/10/2015

20000	==		-	-		-		-
-	6.,.	E 50.0	Estin	rices.	211		Fig. 10,80 844 01	Co. American
		12		=	17 400	#	Silver and	10 1000
-			- tester		11:20			10-3-
-25-		11-	= #		100	-	, Pr.	10.755
and these is		na intrinsi mer	-					
1000	200			2000				_
-		14	1	111				
		1 4		In the				
Amount and	- 6							
1000					-			
man bud to train. If	-	E	- 160	111			0.000	
		25			57510			27/16



THE RESIDENCE OF STREET	19967 AB 57
The state of the s	Sec. 19.10
Toronto April	4.12
The same of the same of the same	O' lastine D
THE RESERVE TO BE SHOULD B	
was all and faithful	Paris
ethy charge to Chickenson.	
Seens	20 harrior
Titoring business	Therein .
Service and the service of the servi	Applied Burnkfled
	THE STREET, STREET
to be opened from any 2 Thinks	

HACKSON	NOTE:		NOT.	CONTRACTOR (T)	9.410333
	0 == 0 10 == 0 10 == 0		0 to 2 to	Plane transa	
	Hotel Hotel Story	200		100 E (1000)	
	Hod-14	27 1			
Marie Control	tida (larro la				
MINISTER STATE			Parties to Part	and .	
- 9	AARTIN BE	- Maci		40	Strange.
Diet -	- 10			2	100
	79140			4	The same
State	144-446	E 25			
					Discount
-	Sistered Ireal	E &		11.00	Tito-manus Tito-manus
-			271		
	Sistered Ireal	E &	211		Till States
	Sistered Ireal	E &	T		Till States

_	7567	Welman		THE PERSON NAMED IN	100
-	110	II. 12-11-1	10-16		-
-	917		0-39194		
776	377.1	Make I	\$1.30mm	-	4000
100	1	Traille Trail	2000	STATE OF THE PARTY OF	
mine I Character Statement of the Mineral	man to the s	DESCRIPTION OF THE PARTY NAMED IN			
Total Control	1	The second	_	-	
	-	TA Deep No. 100			
200					_
Proprieto.	B 1	THE REAL PROPERTY.	_		
					_
Viene ()		The same of the same		ri Oan	
	-	I 95		7777	
talbute talbute to south		F D			



	Arthur Mile		en/formati	Currentino	chear, .
inche II, Marien	med Trees			90-mW	
Andread State of the last of t	Carlotte Street	136	LAMBER TO	OF 57	Y
la-la-	Tibli		Sai Milano	- PEAK	
i-	17		Arry completed	381	C.F
Description (TS)		Description of the other	m The Name	121	
1115	CUESTI II	- V WALK!	Totales		NAME OF TAXABLE PARTY.
200			Process.		
and the or through	hand had distanted				
cham -			Dynas	2004	
Distance in					
			The bear		
2			1964		a links
Chemist.	100		Starting Systems	CAMBURY TO	
Territor (1920 for	etit Faret				
arre an	29 100			de la	
		-		7-7-7	-
USCOTON	No. of Street,	10.1	may:	THE REAL PROPERTY.	Do I named
	Det D		West	Section Contracts	
		de State	Design	13"	
here.	5-			1.3	- 85-
Det in		(1) to	(1) reason		the beautiful
	11	11 100	(2 me		124
					100
	Tito and				#1000 C
	II tomo	13 report		See	
Herman	Own	Distance.		Tel SAR-	
		2000		21111	
_	200				
-	maleutic (A)				
-	4	2 2			
and the contract of	1				
La casa de					
STATE OF THE PARTY	-		E-170-		
	wi e		-		
7948	-	1470, 1/2 (14.14	-	lated .	STORMAN
Steel .					100
Beer				E-	
	The St.			-	10000
	The same	arter trans.		1 1 1 1	10000
	Transport			1- 1- 14 14	The same
(Shell)	10.00	arter trans.		1 1 1 1 1 1 1 1 1 1 1 1 1 1 1 1 1 1 1 1	10000
pto ()		arter trans.		1- 1- 14 14	To the second se
. ,		arter trans.		1 1 1 1 1 1 1 1 1 1 1 1 1 1 1 1 1 1 1 1	lar const

_	7007		-		-		
-	9.1	2.0		E-11			1200
-	44	fine (fine		100	in-		III Time and
146	100-1			97.46		100	75.5-6
North	4.4	No. Arms	0- 100 2000	10.00		200	A STATE OF
mint reason	-	Secretary Section	Name of Street				
2200000	epicacionis menti	2004000	100.00	NAME OF TAXABLE	-	_	
	1 2		1991	I man a			
-	-			14	-		
The rate and			The same of	1254			
	_			1.00			
man bear	*	-					
Crisia, S	Page 1		II			n 210-	
Silver 7 Steel Sell	-						
1. Seeks 5:40.30			. Pri				
	4	3794	(No.			1 1 1 1 1 1	
-			17%				






period .	1227		PROFESSION.		- 60		web :
-	-	222	Dan Danie	- 0	-	-	-
-	1	摆	12 12 12		35	24	Patrick
1000			- Control		-		
100 miles		E	when the		-	(9.9)	The state of the s
1200	POLICE	10101	D'HOUS	-		C275	
-		110	S. SECTION S.	-			
	-				_		_
Seatonia			ST TO LOW	112			
HEET.				11			
Se S. Miletake	1000					n IIne	
MARKET AND ADDRESS OF THE PARKET AND ADDRESS		-3	- 1	× 600	Diese.		









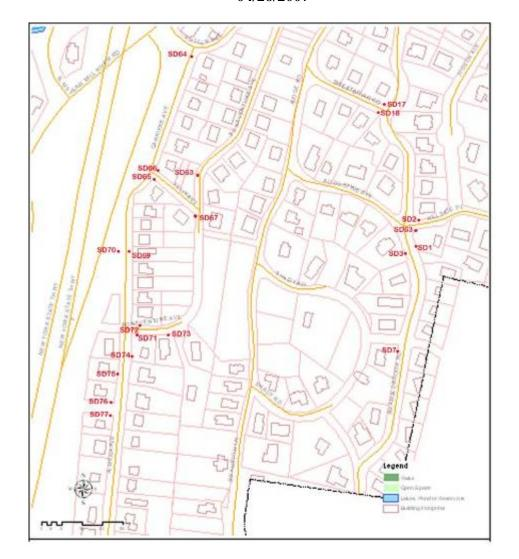








Item 9: Storm Drain Mapping AHS AP Environmental Science Class 04/26/2007





SD1: N41°00.434'W73°50.834' Empty, slight debris, no smell, tar is sticky



SD2: N41°00.452"W73°50.826' Flow SE to NW, no debris, no smell



SD3: N41°00.432'W73°50.836' Standing water, slight debris, no smell



SD7: N41°00.379W73°50.842' Standing water, slight debris, no smell



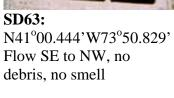
SD17: N41°00.518'W73°50.852' Standing water, slight debris, no smell



SD18: N41°00.512'W73°50.857' Standing water, slight debris, no smell



SD63: Flow SE to NW, no





SD64: N41°00.545'W73°50.995' Empty, no debris, no odor



SD65: N41°00.476'W73°51.023' Empty, slight debris, no smell



SD66: N41°00.478'W73°51.023' Empty, no debris, no smell



SD67: N41°00.455'W73°50.994' Empty, slight debris, no smell



SD68: N41°00.476'W73°50.990' Empty, no debris, no smell



SD69: N41°00.433'W73°51.044' Standing water, slight debris, no smell



SD70: N41°00.433'W73°51.049' Flow SE to NW, heavy debris, no smell



SD71: N41°00.389'W73°51.041' Standing water, heavy debris, no smell



SD72: N41°00.390'W73°51.040' Flow SE to NW, heavy debris, no smell



SD73: N41°00.388'W73°51.011' Empty, slight debris, no smell



SD74: N41°00.376'W73°51.042' Standing water, slight debris, sewage odor



SD75: N41°00.368'W73°51.052' Standing water, no debris, no smell



SD76: N41°00.349'W73°51.055' Standing water, no debris, no smell



SD77: N41°00.342'W73°51.055' Empty, no debris, no smell



VILLAGE OF ARDSLEY STORMWATER MANANGEMENT ARDSLEY PARKS & RECREATION DEPARTMENT



Clean Your Backyard Stream

Saturday April 28th Sprain Brook at Ashford Park

8 AM to 9 AM:

Pick up garbage bags next to Snack Bar

11 AM to 12 PM:

Drop off bags at the park

Get a coupon for a free soda at the Snack Bar

Help us clean up the banks of the Sprain Brook <u>or</u> Pick up a garbage bag to clean up your own backyard stream



For more information – 693-1550 Village of Ardsley Stormwater Management













Village of Ardsley #NYR20A316 **Item 11: Spills and Illegal Dumping**

DATE	LOCATION	INCIDENT	REPORT
3/26/2007	Park Avenue	Beer cans dumped on front lawn	Ardsley Police Department
			AP-000664-07
4/03	Ashford Park	Truck dumping debris at rear of park	AP-000732-07
5/17	Elm Street	Dumping used furniture at DPW	AP-001114-07
5/18	775 Saw Mill River Road	Dumping debris onto rear property of motor inn	AP-001126-07
8/24	Oak Hill Road	Dumping four bags of garbage onto private property	AP-002025-07
11/25	867 Saw Mill River Road	Attempted dumping of lumber and trash at Water Wheel property	AP-002740-07
2/10/2008	Concord Road	Dumping leaves	AP-000306-08

Item 12: Stormwater Runoff Issues

Date	Address	Report	Problem	Resolution
		Method		
4/16/2007	686 Saw Mill River Rd	Report to SMO	Drainage from pipe installed at 690 Saw Mill River Rd	SMO inspection, Owner of property responded that pipe was installed by Army Corps of Engineers as part of flood control measure, backflow occurred due to overwhelming Noreaster storm (4/15/2007), no further correction
4/17/2007	14 Flintlock Lane	SMO inspection	Inadequate erosion control at construction site	SMO inspection (SWPPP #5154), issued violation, Ardsley Village Court appearance 5/14/2007 (fine paid), problem corrected by installation of silt fence
2/9/2008	731 Saw Mill River Rd	Report to SW Asst	Suds seen at outlet of roof drain	SW Asst inspection, Checked runoff water pH (pH 6.5), will reinspect during next storm

Item 13: Ardsley Department of Public Works Operations Log



Village of Ardsley

Department of Public Works

Manual of Operations and Maintenance Log

(Phase II Stormwater Management Program)

Village of Ardsley #NYR20A316

Routes: A = Ashford EV = Entire ROUTES	Ave, H = Heatherdell Rd Village DATE	Route: Entire Village (litter and small brush)	Routes: A = Ashford Ave, H = Heath	erdell Rd
	<u> </u>	(litter and small brush)		
ROUTES	DATE	(EV = Entire Village	
	21112	DATE	ROUTE	DATE
EV	2/28/2007	3/29/2007	Н	3/30/2007
EV	3/28	4/12	A	4/2
EV	4/4	4/17 (9" rain)	Library (2 Blow-offs)	4/11
A	4/16 (9" rain)	4/20 (flood)	Elm St / Bridge St / creeks	4/17
Н	4/17 (9" rain)	4/23 (flood)	Bramblebrook creek	4/18
EV	5/21	4/28 (Ardsley SW)	Н	4/27
EV	6/4	5/21	EV	5/28
EV	6/20	6/20	A	6/1
EV	8/2	8/6	Ponding Area #1	6/7
EV	10/1	9/6	Ponding Area #2	6/8
EV	10/10 (rain)	12/12	Interceptor Ditch #1	8/2
EV	11/6		Interceptor Ditch #2	8/3
A	11/26		Bridge St creek	8/31
EV	12/14		Library Blowoffs (2)	9/4
			EV	10/30
			A	11/21
			Н	11/28
			EV	12/12

Catch Basin Internal Clean-out

LOCATION	# of BASINS	DATE
Center Street	3	9/25/2007
Western Drive	3	9/25/2007
Lincoln Ave	8	9/25/2007
Prospect	6	9/25/2007
Riverview	4	9/26/2007
Almena Ave	8	9/26/2007
Ridge Road	3	9/26/2007
Bramblebrook Rd	7	9/26/2007
Judson Ave	4	9/26/2007
Taft & McKinley	6	9/26/2007
Ashford Ave	12	9/27/2007
Park Ave	2	9/27/2007
Orlando Ave	4	9/27/2007
Eastern Drive	3	9/27/2007
Plainview	1	9/27/2007
Grandview	2	9/27/2007
Abington Ave	3	9/28/2007
Exeter	3	9/28/2007
Cross Rd	2	9/28/2007
Mt View	4	9/28/2007

Street Sweeping

Routes: HN = North of Heatherdell Rd

HS = South of Heatherdell Rd AN = North of Ashford Ave AS = South of Ashford Ave

DB = Downtown Business District, Route 9A/Center St

DATE	ROUTES	DATE	ROUTES
3/14/2007	ALL	9/12	DB, HN, HS
3/21	DB, AN, AS	9/19	DB, AN, AS
3/28	DB, HN, HS	9/26	ALL
4/11	DB, AN, AS	10/3	DB, HN, HS
4/18	DB, HN, HS	10/10	ALL
5/2	ALL	10/16	DB, AN, AS
5/9	DB, AN, AS	10/24	DB, HN, HS
5/16	DB, HN, HS	10/31	ALL
5/23	DB, AN, AS	11/7	ALL
5/30	DB, HN, HS	11/14	ALL
6/6	DB, AN, AS	11/21	DB, AN, AS
6/13	DB, HN, HS	11/28	DB, HN, HS
6/20	DB, AN, AS		
6/27	DB, HN, HS		
7/11	ALL		
7/18	DB, AN, AS		
7/25	DB, HN, HS		
8/1	DB, AN, AS		
8/8	DB, HN, HS		
8/22	ALL		
8/29	ALL		
9/5	DB, AN, AS		

Road Repair

Location (st/cross st)	Material	Amount (tons)	Date of use
Abington/Western/Judson/Hilltop	7F	2.8	4/20/2007
Almena/Augustine/Ridge/Lincoln	7F	2.0	4/24
Euclid/Taft/McKinley/Prospect	7F	3.1	4/25
Larchmont/Eastern/Revere/Huntley	7F	2.0	4/26
Heatherdell/Crestview/Windsong	7F	4.1	4/30
Various locations	7F	3.0	5/8
Legion/Ashford Park/Agnes	7F	2.0	5/24
Grandview/Bramblebrook/Highland	7F	3.0	6/5
Heatherdell/103 Crestview/2 Western/Eastern	7F	2.2	6/13
Various locations	7F	2.0	6/15
Eastern/Curb, Driveway aprons	7F	2.1	6/22
ASVAC/Exeter/Abington/Mt.View/Legion	7F	3.2	7/2
93 Hilltop/Hilltop-Crestview intersection/	7F	3.0	7/6
Beacon Hill/Huntley			
King St bridge over creek	7F	2.0	7/19
Center/Park/Hillcroft/Heatherdell/Village Square	7F	3.0	8/14
Heatherdell (washout)/Park/Sweetbriar	7F	3.0	8/15
Agnes/Hillcroft	7F	2.0	9/17
Abington/Windsong	7F	2.3	10/16
Heatherdell/Windsong/Elm	7F	2.0	11/1

Road Salt Application

Village (total) or Neighborhood (name)	Amount (tons)	Condition	Date applied
Judson, Lincoln	0.25	Ice, runoff	1/10/2007
Village (3:30 PM)	2.0	Light snow	1/18
Village (4:30 AM)	5.0	Snow	1/19
Village (9 AM)	2.0	Snow showers	1/22
Various locations	0.25	Ice patches	1/23
Village (6 AM)	2.0	Light snow	1/25
Heatherdell at Huntley	0.25	Water main break	1/27 - 1/28
Various locations	1.0	Ice patches	1/28
Various locations	0.5	Ice patches	1/29
Village	4.0	Snow	1/30
Village	6.0	Snow	2/2
Village	10	Snow, sleet	2/14
Various locations	0.5	Ice patches	2/16
Village	20.0	Snow (8")	2/25
Village	14.0	Snow	2/26
Village	5.0	Flurries	2/27
Village	18.0	Heavy snow	12/2
Village	6.0	Snow squalls	12/4
Village	20.0	Snow, sleet	12/13
Village	6.0	Snow (3"), sleet	12/16
Various locations	5.0	De icing	12/17
Various locations	4.0	De icing	12/18
Various locations	4.0	De icing	12/19
Village	10.0	Snow, sleet, freezing rain	12/31

Vehicle type	#	Wash or Maintenance (brief description)	Date serviced
Packer	15	Replace rubber gasket hopper (leak)	3/13/2007
Dump	5	Replace brake line (leak)	3/15
Pick up	11	Replace brakes and seals	3/20
Tractor	2	Replace seal on piston arm (leak)	3/21
Crown Vic	94	Change 2 tires, replace gears in rear	3/22
Packer	15	Diagnostics brake system	3/23
Dump	5	Replace 2 hub, repair seals on axel	3/26
Tractor	2	Replace bearings on front axel	3/26
Charger	Chief	Routine maintenance & lube	3/27
Tractor	1	Install 2 pistons & seals	3/28
Pick up	7	Steam clean & lube	4/2
Packer	12	Routine maintenance & lube	4/3
Pick up	9	Routine maintenance & lube	4/5
SUV	2013	Replace catalytic converter	4/9
Bus	SB	Replace brakes (front), routine maintenance & lube	4/10
Ladder	LT	Routine maintenance & lube	4/12
Pick up	6, 10	Routine maintenance & lube	4/16
Dump	5	Replace rear brake chambers & slack adjusters	4/17
Packer	14	Replace hydraulic tank (leak) & drain plugs	4/18
Bus	SB	Replace front & rear brakes	4/19
Crown Vic	95	Replace front & rear brakes, change 4 tires	4/20
Payloader	PL	Replace piston & seals (bucket)	4/27
Dump	1,3,5	Steam clean & lubricate	4/30
Pick ups	4,6,7,9,11	Steam clean & lubricate	4/30
Packer	8	Routine maintenance & lube	5/3
Bus	SB	Replace AC high pressure hose	5/4
Crown Vic	94	Replace upper control arm & bushings	5/8

Vehicle type	#	Wash or Maintenance (brief description)	Date serviced
Packer	15	Replace air chamber	5/11
Pick up	10	Replace drive shaft	5/14/2007
Packer	12	Steam clean, lubricate, replace brake chambers	5/18
SUV	2012	Replace spark plugs, routine maintenance	5/25
Packer	8	Repair hydraulic hose, replace all fluids & lube	6/5
Crown Vic	MGR	Routine maintenance, lube, replace 3 tires	6/6
Packers	14,15	Wash & lube	6/15
Packers	8, 12	Wash & lube	6/18
Packer	8	Install 2 new tires	6/19
Pick up	10	Replaced seized clutch on pump	6/20
SUV	94	Routine maintenance & lube, 3 tires, hoses	6/22
Pick up	11	Routine maintenance	6/27
Pick up	10	Replace alt. compressor, serpentine belt, O rings	6/28
Packer	12	Repair sled mechanism	7/9
Pick up	9	Routine maintenance & lube	7/12
Packer	8	Routine maintenance	7/17
Crown Vic	98	Replace carburetor	7/17
SUV	94	Repair & recharge AC system	7/19
Tractor	1	Fuel pump	7/30
SUV	HW1	Routine maintenance & lube	7/31
SUV	96	Routine maintenance & lube	8/1
Crown Vic	95	Routine maintenance & lube	8/7
Pick up	6	Replace fuel line	8/14
Pick up	4	Undercoat entire chassis	8/17
Pick up	9	Routine maintenance & lube, replace brakes	8/20
Pick up	9	De-rust all 4 wheels, weld chassis	8/21
Pick up	9	Replace 2 tires, replace pressure plate	8/22

Vehicle type	#	Wash or Maintenance (brief description)	Date serviced
Pick up	10	Replace belts & hydraulic line	8/24
Pick up	10	Replace upper & lower ball joints, lube	8/30
Pick up	9	Repair fuel tank	9/4
Crown Vic	94	Replace AC compressor	9/6
Dump	5	Drain rear end, replace bell housing & fellings	9/7
Packer	8	Replace hydraulic line, oil pan	9/10
SUV	93	Replace manifold (leak)	9/14
Pick up	11	Replace front & rear brakes	9/11
Dumps	1,3,5	Wash & lube	9/18
Pick ups	4,6,7,9,11	Wash & lube	9/18
Packer	15	Replace 10 tires	9/21
Crown Vic	98	Replace brakes & rotors	9/25
Pick up	11	Routine maintenance & lube	9/26
Pick up	7	Routine maintenance & lube	9/27
Pick up	4	Routine maintenance & lube	9/28
Pick up	6	Replace 6 tires	10/1
Pick up	6	Routine maintenance & lube	10/2
Charger	Chief	Routine maintenance	10/3
Packer	12	Routine maintenance & pre-inspection	10/4
Packer	8	Routine maintenance & lube	10/15
Packer	8	Replace 8 tires	10/15
Packer	15	Routine maintenance & lube	10/19
SUV	2013	Replace battery & all connections	10/19
Ladder	LT	Replace O rings, routine maintenance	10/22

Vehicle type	#	Wash or Maintenance (brief description)	Date serviced
Tractor	1,2	Winterize, replace filters & injectors	10/23
Payloader	PL	Winterized & steam clean linkage	10/23
Dump	1	Winterize	10/24
Ladder	LT	Replace seals & O rings	10/25
Packer	14	Pre-inspection tune-up & maintenance	10/26
Dump	1	Steam clean & undercoat	10/29
Dump	3	Winterize & steam clean	11/1
Dump	5	Pre-inspection Pre-inspection	11/6
Pick up	10	Sand & grind dump body, weld in metal plate	11/7
SUV	HW1	Replaced master cylinder	11/8
Crown Vic	BI	Replace fuel pump, routine maintenance	11/14
SUV	95	Diagnostics	11/15
Pick up	11	Diagnostics	11/16
Dumps	1,3,5	Wash & lube	11/19
Pick ups	4,6,7,9,11	Wash & lube	11/19
Mowers	1,2,3	Wash & lube	11/19
Packer	15	Replace hydraulic line	11/28
Pick up	6,7,11	Wash	12/3
Dump	1,3,5	Wash	12/4
Packer	15	Install new brake cylinder	12/4
Pick up	10	Replace front right hub	12/14
Dump	5	Replace transfer core	12/15
Ladder	LT	Replace hydraulic line	12/17
Crown Vic	98	Replace brakes	12/18
Pick up	7	Replace transmission fluid line	12/20
Packer	8	Routine maintenance, 2 rear tires	12/24

Incident Report

Location (st/cross st)	Description (water main, sewage)	Date incident	Repair (DPW or other)	Date repaired
148 Heatherdell/Windsong	Ejector pump	5/27/2007	Greenburgh	5/27/2007
2 Western Drive	Blocked sewer	6/1	DPW	6/1
2 Western Drive	Blocked sewer	8/10	DPW	8/10
2 Western Drive	Preventive Maintenance Flush	9/13	DPW	9/13
2 Western Drive	Preventive Maintenance Flush	10/18	DPW	10/18
2 Western Drive	Preventive Maintenance Flush	11/20	DPW	11/20
Heatherdell/Huntley	Water main	1/27/2008	United Water	1/28/2008
Beacon Hill/Maj Appleby	Water main	2/16	United Water	2/17

Item 14: Village Board Resolution Authorizing SMSI Salt Shed Grant Application

Village of Ardsley

JAY 6, LEON

Tructure
LARRY J NARDECCHIA, JR - Deputy Meyer
GARY J. MAGONE
PETER R PONCHYO
REVEALY & LEVINE



907 Ashford Avenue Andeley, New York 10502 (914) 692-1556 Fax (914) 693-3700 www.ardsleyvillage.com CECRGE F. CALVI.

Wage Transcer MADION OF MAIO

Village Clock BARBARA A. BERARDI

RESOLUTION REGARDING SALT SHED GRANT APPLICATION

GRANT AUTHORIZATION-NEW YORK STATE DEPARTMENT OF STATE SHARED MUNICIPAL SERVICES INCENTIVE (SMSI) AWARD

Tr. Porcino: RESOLVED: that the Mayor and Board of Trustees of the Village if Ardsley, New York authorize George Calvi, Village Manager to submit and application as applicant to the New York State Department of State for a grant under the Shared Municipal Services Incentive (SMSI) Grant Program for the 2007-08 Program Year. The grant application will be submitted under Category 2: Shared Highway Services Incentive Awards for a project titled "Construction of a Salt Shed."

The Village Manager of Ardsley, George Calvi, was designated the Lead Applicant Contact Person and is authorized by the Ardsley Village Board to execute all financial and/or administrative processes relating to this grant application and enter into an IMA consistent with the terms of this resolution. The maximum amount being applied for through this program shall be \$400,000. The local share to be provided by the coapplicants shall be \$40,000.00. The Village of Dobbs Ferry shall provide as its share of the local match a maximum of \$20,000.00. The project co-applicant, the Village of Ardsley, shall provide as its share of the local match at a maximum of \$20,000.00 as well.

Co-applicants shall be responsible for project implementation and completion such as the construction and operation of the facility, monitoring and reporting on the use of the facility, the details of which will be specified in an Intermunicipal Agreement (IMA). Seconded by: Tr. Malone, and passed unanimously.

I CERTIFY THAT THE ABOVE RESOLUTION IS A TRUE COPY OF A RESOLUTION ADOPTED BY THE BOARD OF TRUSTEES OF THE VILLAGE OF ARDSLEY AT ITS REGULAR MEETING HELD ON DECEMBER 1, 2607

DATED: December 4, 2007

Barbara A. Berardi, Village Clerk